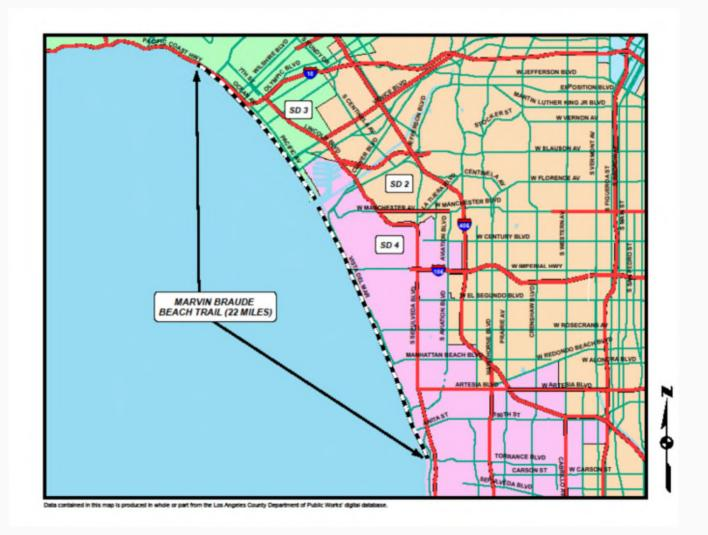


Supervisorial District 3

- The Marvin Braude Beach Trail is a 22-mile long path along the Pacific Ocean coastline that stretches from Will Rogers Parking Lot (Los Angeles) to Torrance County Beach
- Trail goes through the community of Marina Del Rey and the cities of Los Angeles, Santa Monica, El Segundo, Manhattan Beach, Hermosa Beach, and Torrance
- The existing path is used by more than 5 million users in the summer time for walking, jogging, and riding bicycles







#### **Project Goals**


- Close the 0.6 mile gap from Pacific Palisades to Santa Monica which will create a 6-mile continuous pedestrian walkway to Venice
- ➤ Widen the existing path from the existing 12 to 14 feet wide to two 12 to 14-feet paths and create two separate and exclusive paths accommodating both pedestrians and bicycle users













**Existing Path** 





**Proposed Path** 





**Existing Path** 





**Proposed Path** 



- Partially Funded by \$3M Active Transportation Program Grant
- Construction is scheduled to start in early 2020
- Trail will be accessible during construction. Signs will be posted notifying trail users of intermittent daytime closures two weeks in advance of closures.



#### **Contact Information:**

Yggy C. Ruiz, P.E. Project Manager

yruiz@dpw.lacounty.gov

(626) 458-3931

